
Planning for Biodiversity Conservation in the Sudbury River Valley

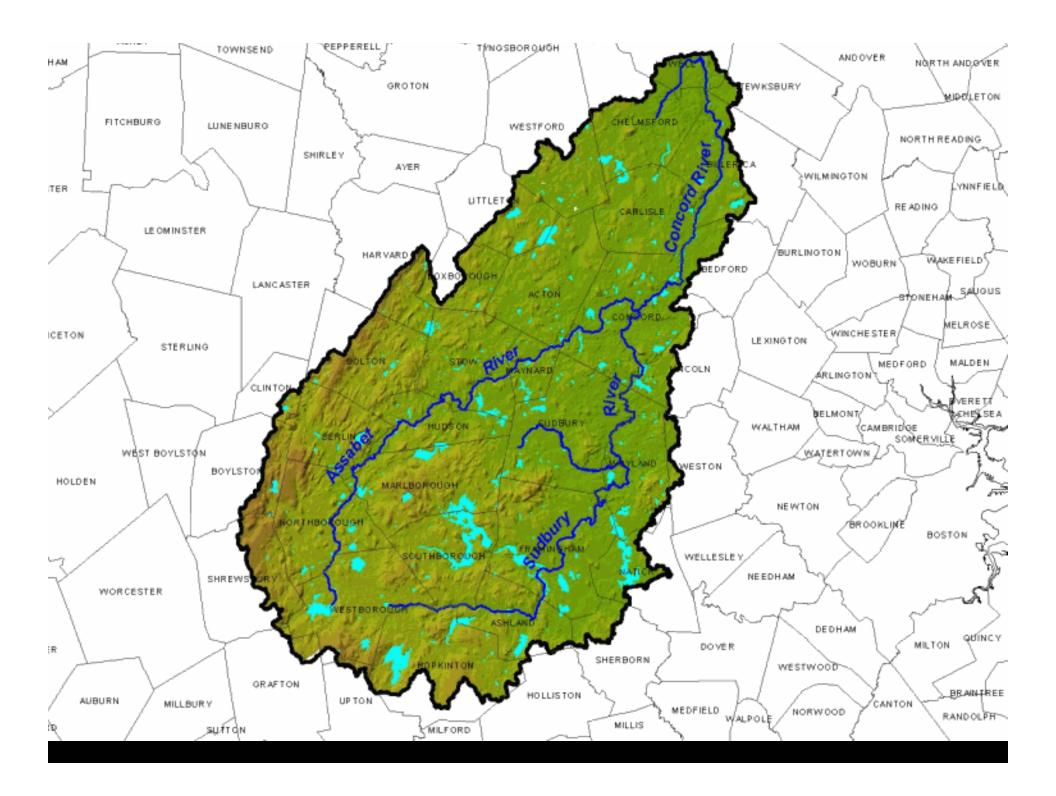
Sudbury Valley Trustees
April 2007



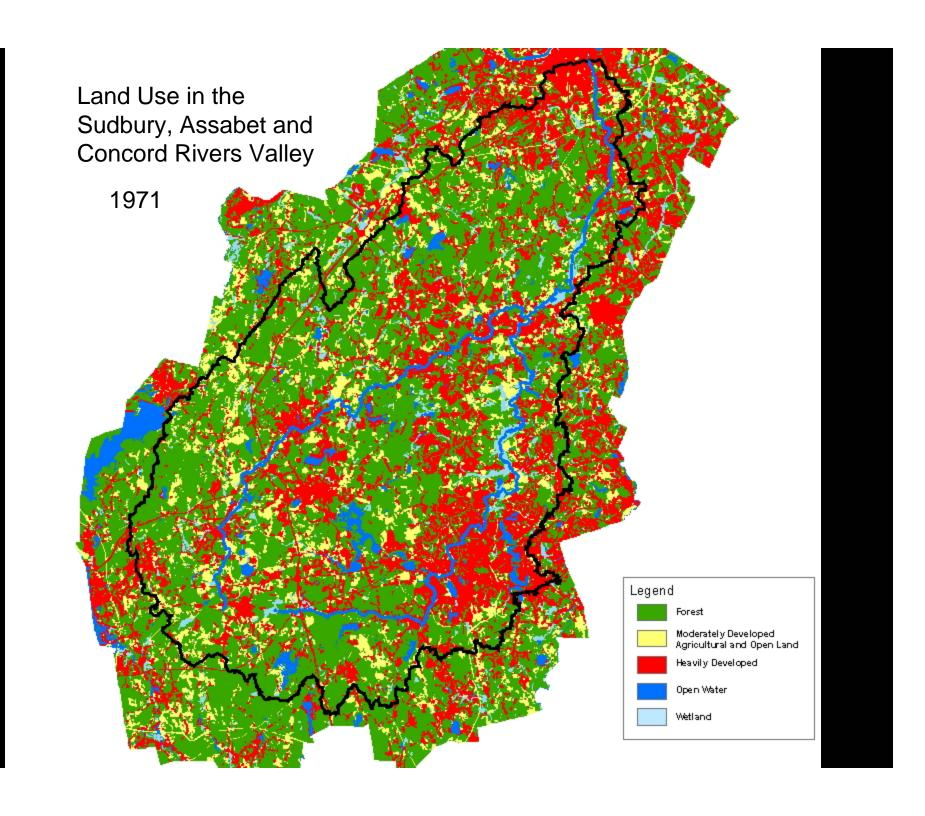


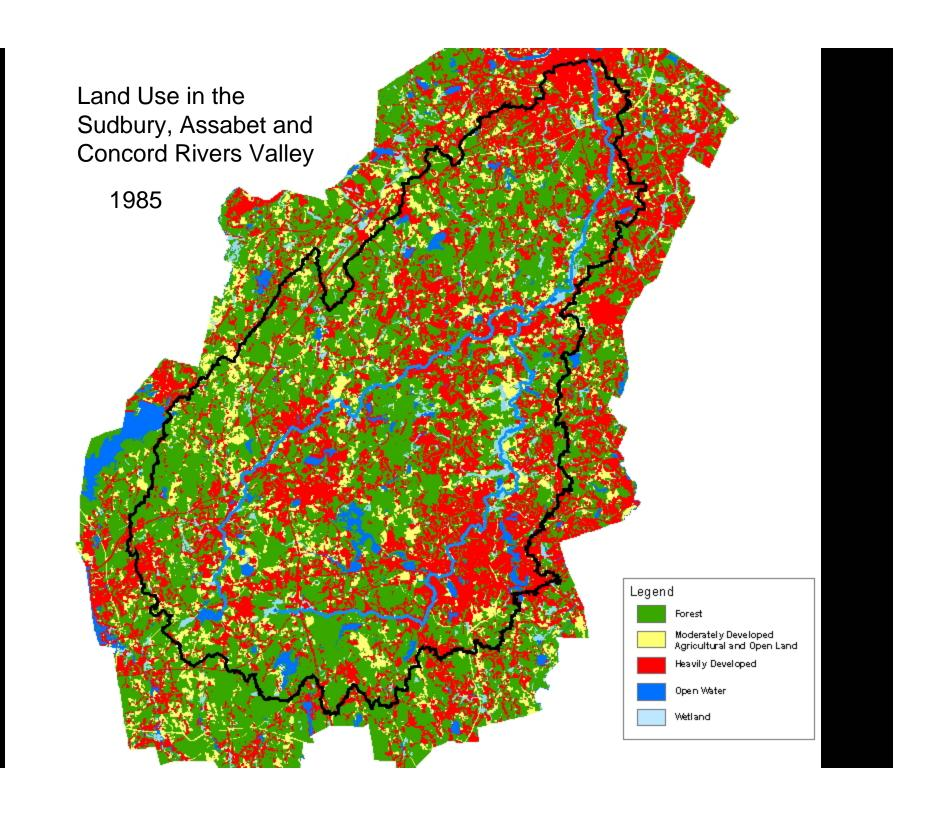
About SVT

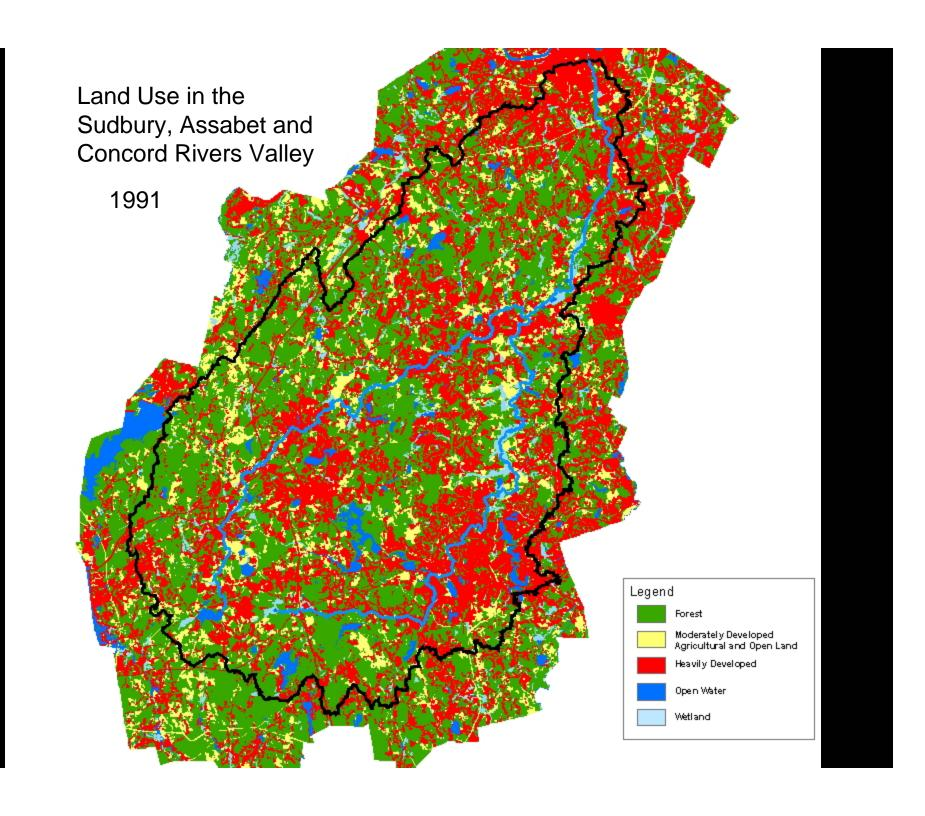
- Eight full-time and two part-time staff
 - Two land protection staff
 - Two stewardship staff
- 3,500 members (households)
- Interests in land:
 - 2,000 acres owned in fee as reservations
 - 1,000 acres of conservation easements

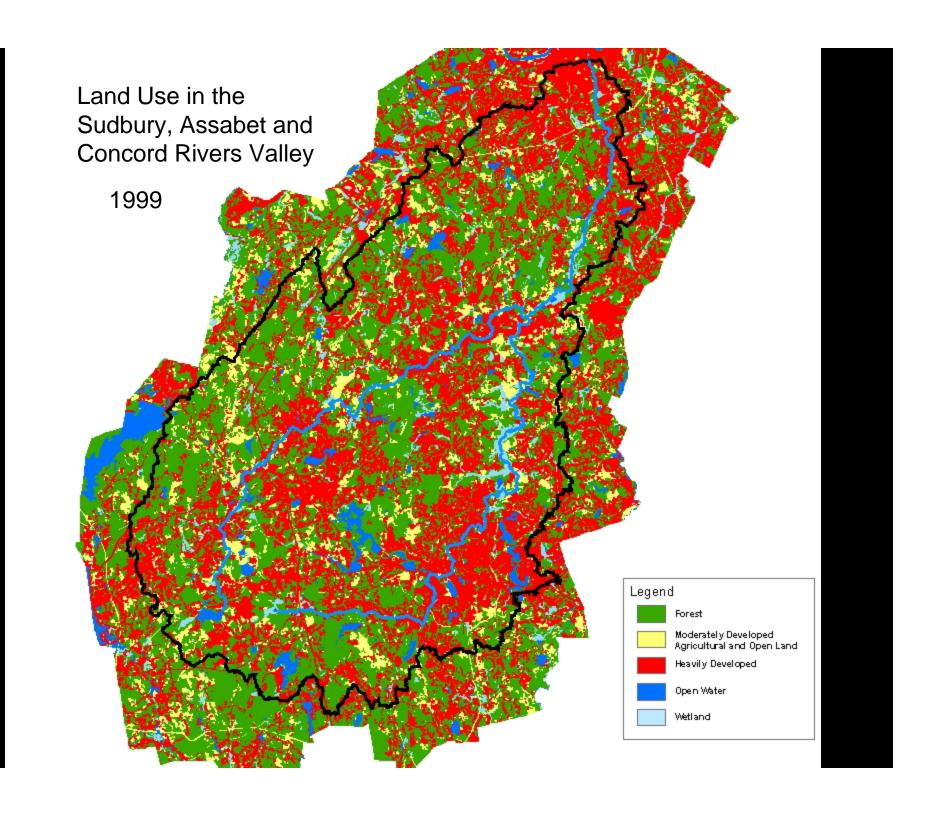






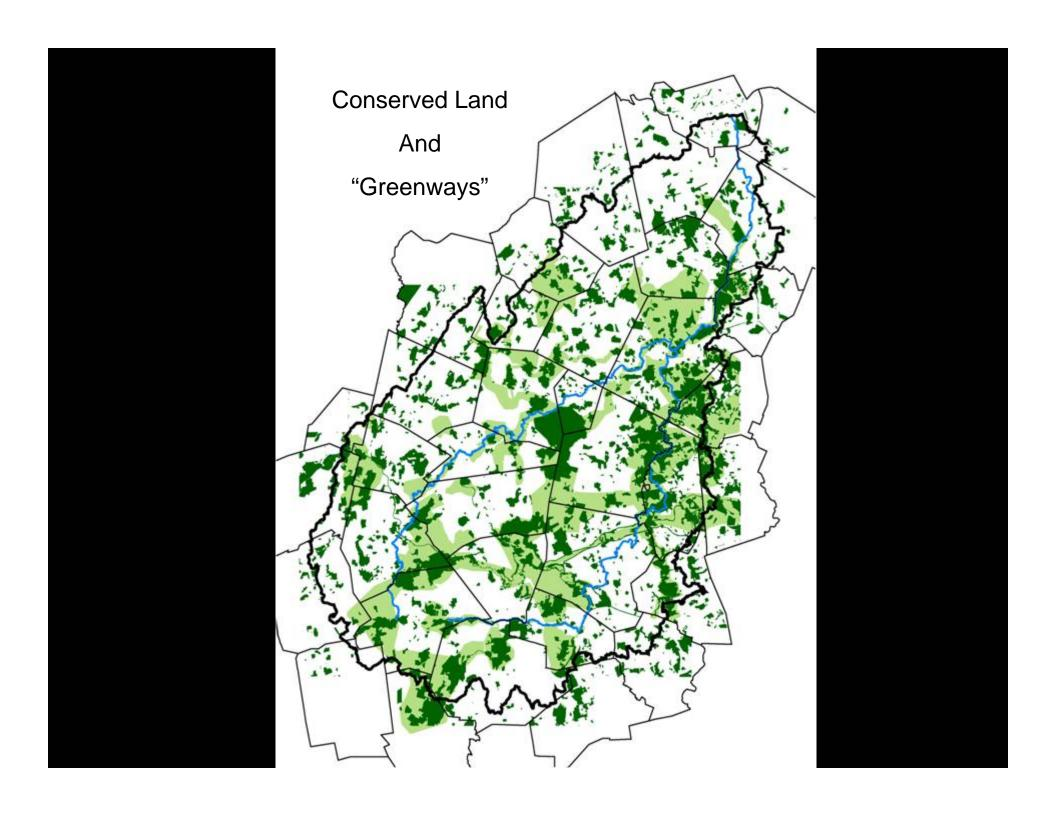


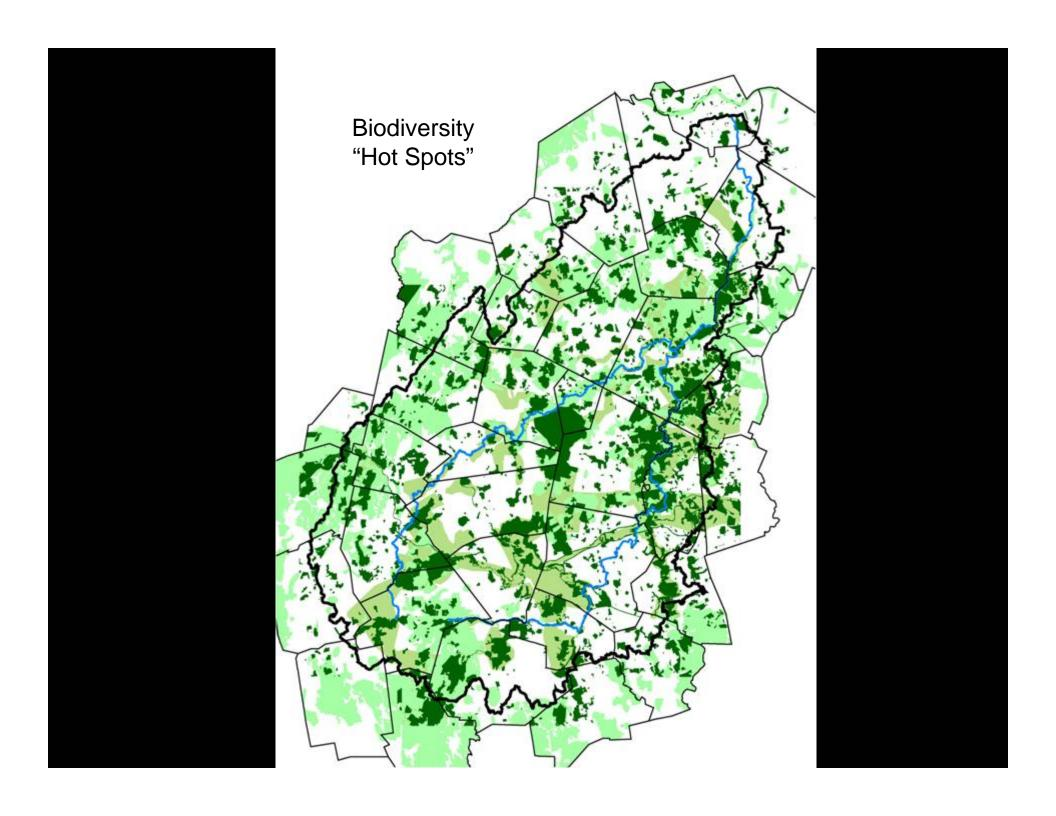


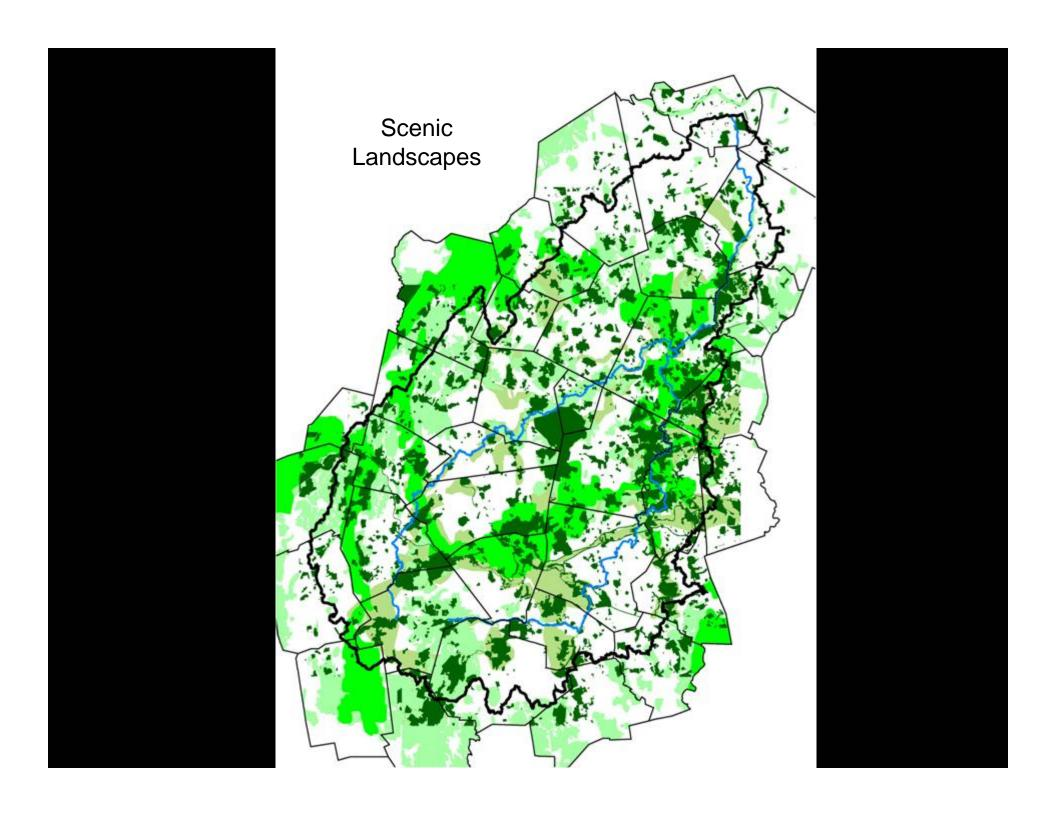



Strategic Planning for Land Protection

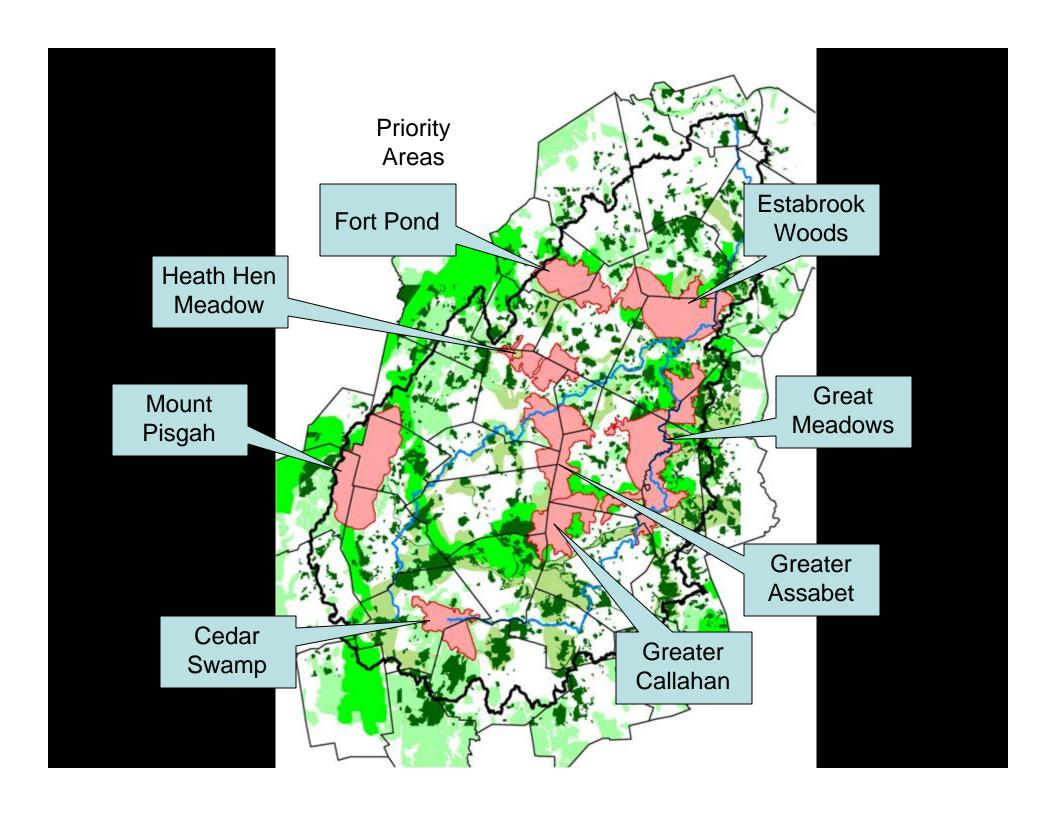
- 1,500 acres over 5 years (300 ac./yr.)
- 80% of acres "regionally significant"
 - Priority Areas
 - Flagship Properties
- 20% staff time dedicated to priority project cultivation in "Priority Areas"











Priority Area Analysis

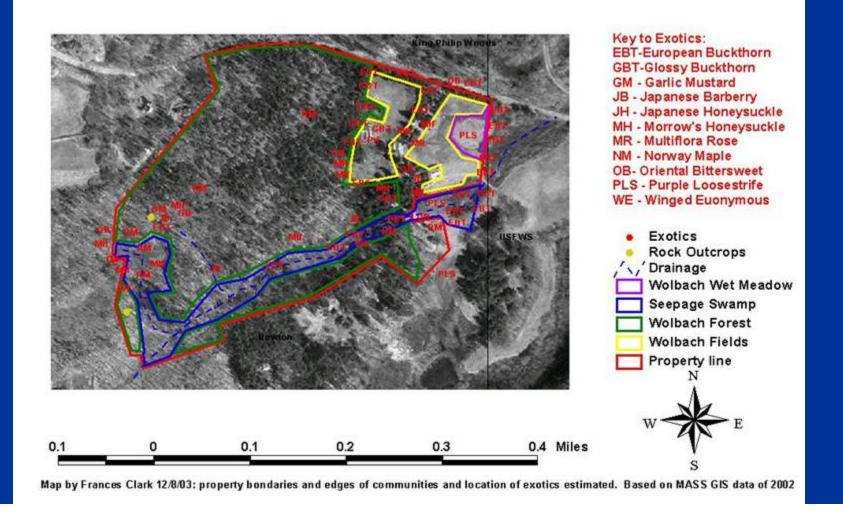
- Located in parts of 19 out the 36 municipalities in our watershed.
- Contain 45,105 acres out of watershed's 256,000 total acres (17.6%).
- Range in size from 3,000 to nearly 10,000 acres with a base of 20% to as much as 50% already conserved.
- Other priorities include "Flagship" properties large, signature properties of significant regional importance.

Planning Land Stewardship for Biodiversity Protection

- Knowing the properties:
 - Awareness of all properties with NHESP Priority or Estimated habitat
 - Biological inventories done on most significant properties
- Managing the properties:
 - 20 or so largest reservations have complete management plans
 - Smaller reservations have "reservation data summary sheets"
 - Enhancing habitat on reservations.

Wolbach Farm, Sudbury


Wolbach Farm Invasive Exotic Plants




Turenne Reservation, Southborough

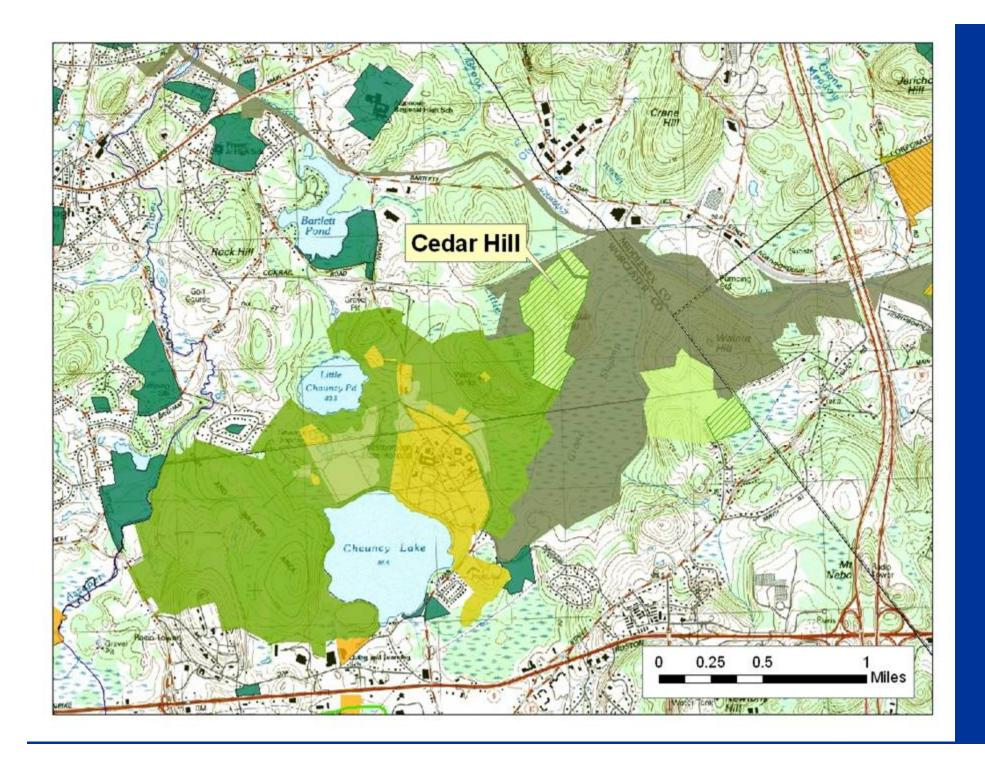


Greenways, Wayland



Fay Fields, Sudbury






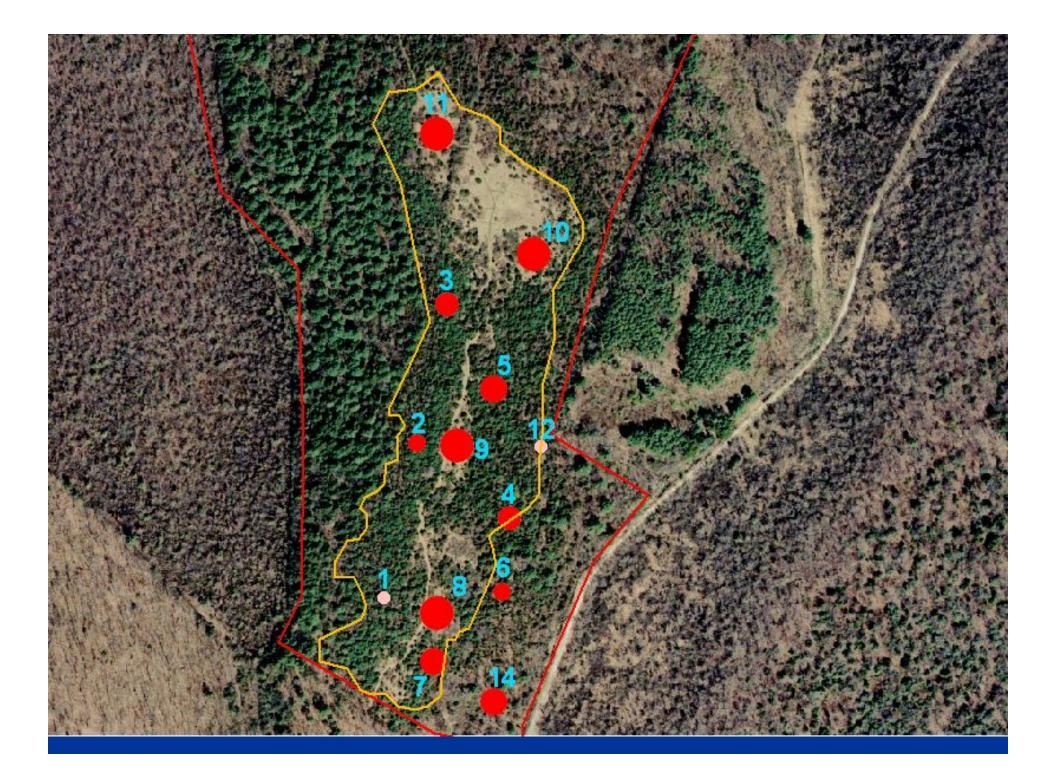


Cedar Hill Shrubland Management





















Golden-winged warbler

Planning tools and resources

- Sudbury Assabet Concord River Basin Study (SuAsCo River Basin Group of the League of Women Voters, 1968)
- Massachusetts Land Inventory (Ma. Dept. of Environmental Management, 1982)
- Greenways Plan for the Suasco Watershed (Sudbury Valley Trustees, 2000)
- SuAsCo (Sudbury, Assabet, and Concord River Watershed) Biodiversity Protection and Stewardship Plan (Clark, 2000)

Planning tools and resources, cont'd.

- Biomap: Guiding Land Conservation for Biodiviersity in Massachusetts (Mass. NHESP, 2001)
- Living Waters: (Mass. NHESP, 2003)
- Massachusetts State Wildlife Plan (Mass. Dept. of Fisheries and Wildlife, 2005)
- Mass GIS

